



REGIONALSPECIALISED METEOROLOGICALCENTRE-TROPICALCYCLONES,NEW DELHI TROPICAL CYCLONE ADVISORY

DEMS-RSMCSPECIAL TROPICAL CYCLONES NEW DELHI DATED 12.06.2023

FROM: RSMC -TROPICAL CYCLONES, NEW DELHI

TO: STORM WARNING CENTRE, NAYPYI TAW (MYANMAR)
STORM WARNING CENTRE, BANGKOK (THAILAND)
STORM WARNING CENTRE, COLOMBO (SRILANKA)
STORM WARNING CENTRE, DHAKA (BANGLADESH)
STORM WARNING CENTRE, KARACHI (PAKISTAN)
METEOROLOGICAL OFFICE, MALE (MALDIVES)
OMAN METEOROLOGICAL DEPARTMENT, MUSCAT (THROUGH RTH JEDDAH)
YEMEN METEOROLOGICAL SERVICES, REPUBLIC OF YEMEN (THROUGH RTH JEDDAH)
NATIONAL CENTRE FOR METEOROLOGY, UAE (THROUGH RTH JEDDAH)
PRESIDENCY OF METEOROLOGY AND ENVIRONMENT, SAUDI ARABIA (THROUGH RTH JEDDAH)
IRAN METEOROLOGICAL ORGANISATION, (THROUGH RTH JEDDAH)
QATAR METEOROLOGICAL DEPARTMENT (THROUGH RTH JEDDAH)

TROPICAL CYCLONE ADVISORY NO. 47 FOR NORTH INDIAN OCEAN (THE BAY OF BENGAL AND ARABIAN SEA) VALID FOR NEXT 120 HOURS ISSUED AT 0900 UTC OF 12.06.2023 BASED ON 0600 UTC OF 12.06.2023

SUB:EXTREMELY SEVERE CYCLONIC STORM "BIPARJOY" (PRONOUNCED AS "BIPORJOY") OVER EASTCENTRAL AND ADJOINING NORTHEAST ARABIAN SEA

THE EXTREMELY SEVERE CYCLONIC STORM "BIPARJOY" (PRONOUNCED AS "BIPORJOY") OVER EASTCENTRAL AND ADJOINING NORTHEAST ARABIAN SEA MOVED NEARLY NORTHWARDS WITH A SPEED OF 08 KMPH DURING PAST 6-HOURS AND LAY CENTERED AT 0600 UTC OF TODAY, THE 12TH JUNE, 2023 OVER THE SAME REGION NEAR LATITUDE 19.6°N AND LONGITUDE 67.6°E, ABOUT 310 KM SOUTHWEST OF PORBANDAR (42830), 340 KM SOUTH-SOUTHWEST OF DEVBHUMI DWARKA (42731), 420 KM SOUTH-SOUTHWEST OF JAKHAU PORT (23.24°N,68.60°E, INDIA), 430 KM SOUTH-SOUTHWEST OF NALIYA (42631) AND 590 KM SOUTH OF KARACHI (PAKISTAN, 41780).

IT IS VERY LIKELY TO MOVE NEARLY NORTHWARDS TILL 14TH MORNING, THEN MOVE NORTH-NORTHEASTWARDS AND CROSS SAURASHTRA & KUTCH AND ADJOINING PAKISTAN COASTS BETWEEN MANDVI (GUJARAT, 42729) AND KARACHI (PAKISTAN, 41780) NEAR JAKHAU PORT (GUJARAT, 23.24°N,68.60°E) AROUND NOON OF 15TH JUNE AS A VERY SEVERE CYCLONIC STORM WITH MAXIMUM SUSTAINED WIND SPEED OF 125-135 KMPH GUSTING TO 150 KMPH.

Forecast track and intensity are given below:

Date/Time(UTC)		Maximum sustained surface	
	(Lat. ⁰N/ long. ºE)	wind speed (Kmph)	disturbance
12.06.23/0600	19.6/67.6	165-175 Gusting To 190	Extremely Severe Cyclonic Storm
12.06.23/1200	19.9/67.5	155-165 Gusting To 185	Very Severe Cyclonic Storm
12.06.23/1800	20.3/67.4	145-155 Gusting To 175	Very Severe Cyclonic Storm
13.06.23/0000	20.7/67.3	145-155 Gusting To 175	Very Severe Cyclonic Storm
13.06.23/0600	21.1/67.3	140-150 Gusting To 165	Very Severe Cyclonic Storm
13.06.23/1800	21.6/67.4	135-145 Gusting To 160	Very Severe Cyclonic Storm
14.06.23/0600	22.1/67.6	130-140 Gusting To 155	Very Severe Cyclonic Storm
14.06.23/1800	22.7/68.0	125-135 Gusting To 150	Very Severe Cyclonic Storm
15.06.23/0600	23.2/68.6	125-135 Gusting To 150	Very Severe Cyclonic Storm
15.06.23/1800	23.7/69.3	80-90 Gusting To 100	Cyclonic Storm
16.06.23/0600	24.3/70.3	40-50 Gusting To 60	Depression
16.06.23/1800	24.9/71.3	25-35 Gusting To 45	Well Marked Low Pressure Area

AS PER INSAT 3D IMAGERY INTENSITY OF THE SYSTEM IS T 5.0/5.0. ASSOCIATED BROKEN LOW AND MEDIUM CLOUDS WITH EMBEDDED INTENSE TO VERY INTENSE CONVECTION LAY OVER CENTRAL ARABIAN SEA BETWEEN LATITUDE 15°N & 22.0°N AND LONGITUDE 63.0°E & 70.0°E. MINIMUM CLOUD TOP TEMPERATURE IS MINUS 93°C.

ASSOCIATED MAXIMUM SUSTAINED WIND SPEED IS 90 KNOTS GUSTING TO 100 KNOTS. THE ESTIMATED CENTRAL PRESSURE IS 966 HPA. SEA CONDITION IS LIKELY TO BE PHENOMENAL OVER EASTCENTRAL AND ADJOINING NORTHEAST ARABIAN SEA.

REMARKS:

THE MADDEN JULIAN OSCILLATION (MJO) INDEX IS CURRENTLY IN PHASE 4 WITH AMPLITUDE LESS THAN 1. THEREAFTER, IT WOULD MOVE ACROSS PHASES 5 AND 6 DURING NEXT 3 DAYS. HENCE, MJO IS LIKELY TO SUPPORT THE ENHANCEMENT OF CONVECTIVE ACTIVITY AND CYCLOGENESIS OVER THE ARABIAN SEA DURING THE SAME PERIOD.

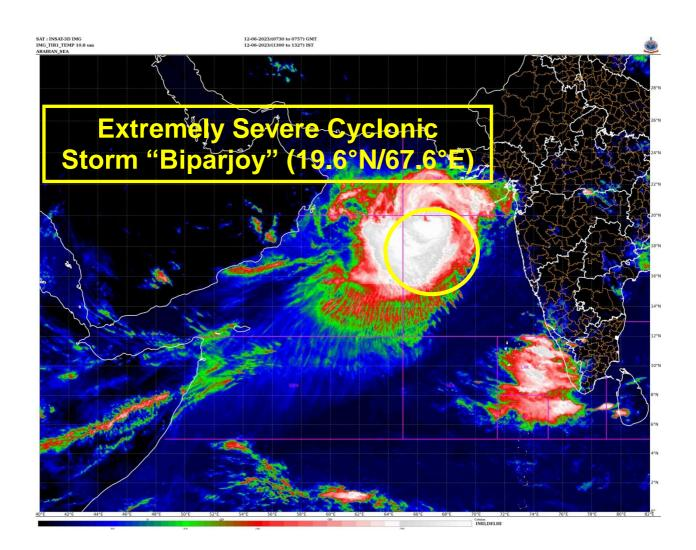
SEA SURFACE TEMPERATURE IS AROUND 30-31°C OVER CENTRAL & ADJOINING SOUTH ARABIAN SEA AND DECREASE TO 28-30°C OVER NORTH ARABIAN SEA. THE CYCLONIC STORM "BIPARJOY" IS CURRENTLY IN A VERY FAVOURABLE ENVIROMENT.POSITIVE LOW LEVEL VORTICITY IS AROUND 300X10-6°S-1*TO THE SOUTH-SOUTHWEST OF THE SYSTEM CENTRE, LOW LEVEL CONVERGENCE IS ABOUT ABOUT 30X10-5°S-1*TO THE SOUTH OF THE SYSTEM CENTRE AND UPPER LEVEL DIVERGENCE IS ABOUT 20X10-5°S-1* TO THE SOUTH-SOUTHWESTOF SYSTEM CENTRE. WIND SHEAR IS MODERATE (20-25 KNOTS) OVER SYSTEM AREA AND IS REDUCED TO 05-15 KNOTS ALONG THE FORECAST TRACK. CURRENTLY, THE SYSTEM IS TRACKING NORTH-NORTHWESTWARD ALONG THE WESTERN SIDE OF THE SUBTROPICAL RIDGE OVER INDIA. WHEN THE SYSTEM WILL APPROACH COAST, IT IS LIKELY TO EXPERIENCE LESSER OCEAN THERMAL ENERGY (40-50 KJ/CM²) AND DECREASE IN MIDDLE LEVEL HUMIDITY DUE TO DRY COLD AIR INTRUSION.

LATEST GUIDANCE FROM VARIOUS MODELS (NCUM-G, NCUM-R, ECMWF, IMD HWRF, IMD MME, IMD MMME) HAS NOW CONVERGED AND ALL OF THESE ARE INDICATING INTIAL NORTH-NORTHWESTWARDS MOVEMENT FOLLOWED BY GRADUAL NORTH-NORTHEASTWARDS MOVEMENT TOWARDS SAURASHTRA & KUTCH COASTS. ONLY IMD GFS AND NCEP GFS ARE INDICATING MOVEMENT TOWARDS PAKISTAN CLOSE TO KARACHI. A CONCENSUS HAS EMERGED AMONG VARIOUS MODELS WITH LANDFALL OVER SAURASHTRA & KUTCH AND ADJOINING PAKISTAN COASTS AND THEIR LANDFALL POINT VARRYING BETWEEN 67.7°E-68.6°E. THE TIMING OF LANDFALL FORECASTS BY THESE MODELS IS VARYING BETWEEN 0600 UTC TO 1800 UTC OF 15TH JUNE.

CONSIDERING ALL THE ABOVE, IT IS VERY LIKELY TO MOVE NEARLY NORTHWARDS TILL 14^{TH} MORNING, THEN MOVE NORTH-NORTHEASTWARDS AND CROSS SAURASHTRA & KUTCH AND ADJOINING PAKISTAN COASTS BETWEEN MANDVI (GUJARAT, 42729) AND KARACHI (PAKISTAN, 41780) NEAR JAKHAU PORT (GUJARAT, 23.24°N,68.60°E) AROUND NOON OF 15^{TH} JUNE AS A VERY SEVERE CYCLONIC STORM WITH MAXIMUM SUSTAINED WIND SPEED OF 125-135 KMPH GUSTING TO 150 KMPH.

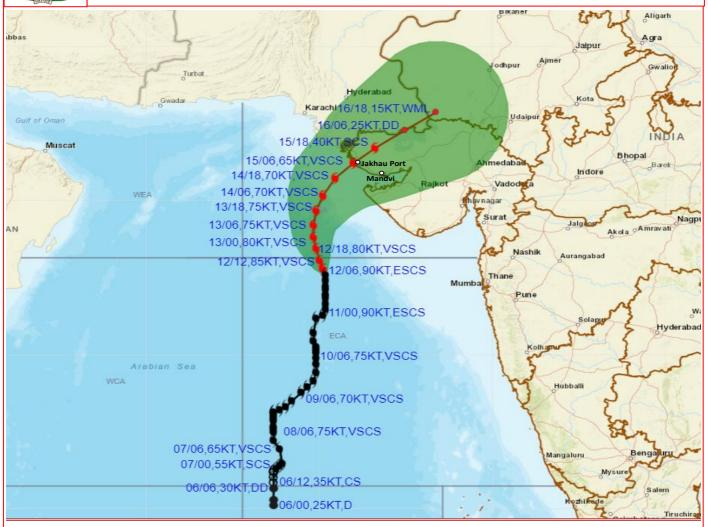
.

MONICA SHARMA SCIENTIST D RSMC NEW DELHI





OBSERVED AND FORECAST TRACK ALONGWITH CONE OF UNCERTAINITY **EXTREMELY** SEVERE CYCLONIC STORM "BIPARJOY" EASTCENTRAL AND ADJOINING NORTHEAST ARABIAN SEA BASED ON 0600 UTC (1130 IST) OF $12^{\rm TH}$ JUNE 2023.



DATE/TIME IN UTC IST=UTC + 0530

L: LOW PRESSURE AREA

WML: WELL MARKED LOW PRESSURE AREA

D: DEPRESSION (17-27 KT)

DD: DEEP DEPRESSION (28-33 KT) CS: CYCLONIC STORM (34-47 KT)

SCS: SEVERE CYCLONIC STORM (48-63KT)

VSCS: VERY SEVERE CYCLONIC STORM (64-89 KT)

ESCS: EXTREMELY SEVERE CYCLONIC STORM (90-119 KT)

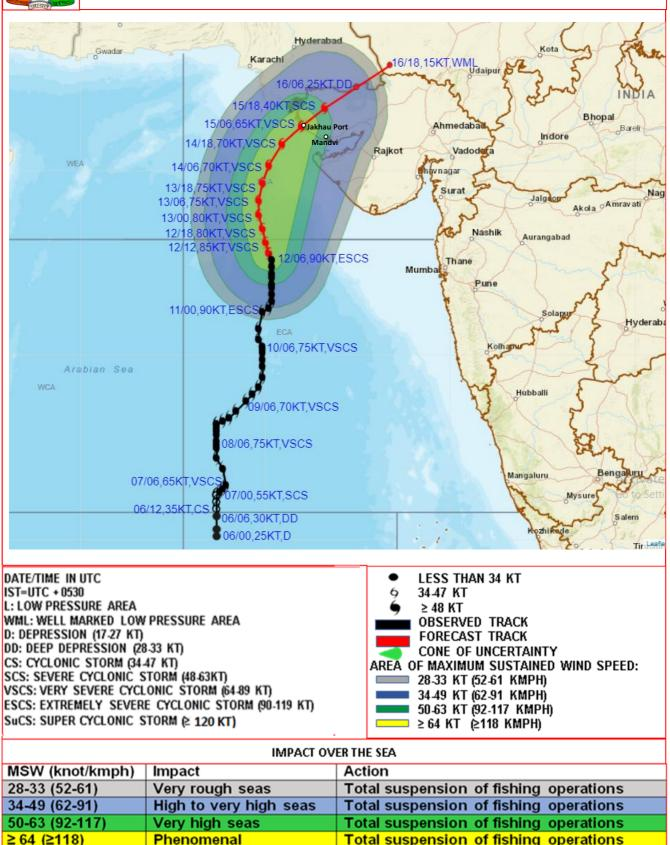
SuCS: SUPER CYCLONIC STORM € 120 KT)

		LESS THAN 34 KT
	9	34-47 KT
9	9	≥ 48 KT
		OBSERVED TRACK
		FORECAST TRACK
		CONE OF UNCERTAINTY

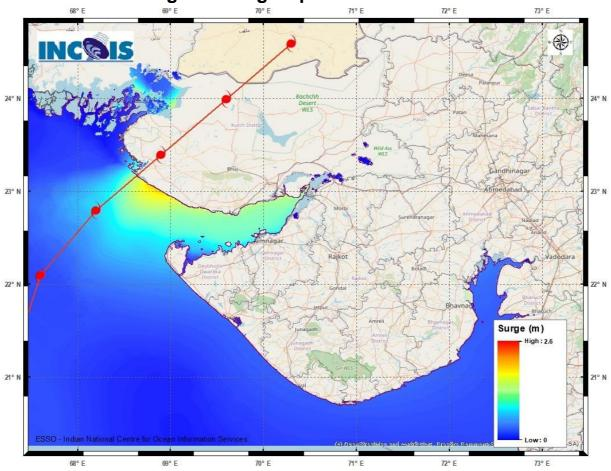
Forecast	DISTANCE(KM) AND DIRECTION FROM STATIONS					
Date and Time	PORBANDAR	DWARKA	JAKHAU PORT	NALIYA	KARACHI AIRPORT	
13.06.23/0600	250, WSW	230, SW	270, SSW	280, SW	420, S	
14.06.23/0600	210, WNW	150, W	160, SW	180, SW	310, S	
15.06.23/0600	210, NNW	110, NNW	10, S	30, WSW	250, SE	
16.06.23/0600	300, NNE	250, NNE	210, NE	190, NE	330, E	



OBSERVED AND FORECAST TRACK ALONGWITH QUADRANT WIND DISTRIBUTION OF EXTREMELY SEVERE CYCLONIC STORM "BIPARJOY" OVER EASTCENTRAL AND ADJOINING NORTHEAST ARABIAN SEA BASED ON 0600 UTC (1130 IST) OF 12TH JUNE 2023.



Storm Surge Warning Map based on Forecast Track



Astronomical Tide on 15 th June 2023						
Station	Time (IST)	Height (m)				
Porbandar	09:37	2.61				
Navlakhi	13:38	7.54				
OKHA	11:36	3.74				
DEENDAYAL PORT (KANDLA)	13:02	6.79				

